

Date: 21 April 2021

**ASX: PRS** 

Shares on issue: 88,298,593

Market capitalisation: A\$11.0M

(@ A\$0.125)

#### **Board of Directors**

Non-Executive Chairman Thomas Mann

Managing Director Jason Beckton

Executive Director John Levings

Executive Director and CFO Peter Nightingale

Non-Executive Director Steve Gemell

# Company Secretary Richard Edwards

#### **Substantial Shareholders**

Robust Resources 10.1%
Peter Nightingale 8.7%
Lonway Pty Limited 6.2%
Thomas Mann 5.0%

info@prospech.com.au +61 2 9300 3333

Level 2, 66 Hunter Street Sydney, NSW, 2000

## **OUARTERLY ACTIVITIES REPORT**

For the guarter ended 31 March 2021

## **Highlights**

#### DRILLING - CEJKOV-ZEMPLIN PROJECT HIGH GRADE SILVER

### **Zemplin Prospect – Silver and Base Metals Targets**

The 2021 field season recently commenced with drilling at Zemplin, a past Slovak Government and Rio Tinto high grade, **silver rich epithermal vein discovery**, made in the early 1990s, but never followed up.

#### **Historical intercepts:**

- VS-19: 2.5m at 514 g/t Ag, 8.3% Zn and 13.3% Pb from 95.0m
- VS-20: 3.7m at 127 g/t Ag, 11.6% Zn and 10.2% Pb from 145.1m.

**Prospech has completed two holes:** CZDD001 and CZDD002, for a **total of 375 metres** in March 2021. Sampling of the core is in progress.

Drilling discovered **40+ epithermal veins in strongly altered volcanics**. **Further two holes planned** in this initial program.



# DRILLING PLANNED – HIGH GRADE GOLD AND SILVER DISCOVERIES, NOVA BANA AND HODRUSA-HAMRE

#### Hodrusa-Hamre - Anton Mine Target - Gold and Silver

- Historical producer of gold and silver, known strike length of 3.5 km.
- Six initial holes for drilling for 2,000 metres, starting April 2021.
- PRS rock chips averaged 8.6 g/t Au, 464 g/t Ag (peak 52.6 g/t Au).
- Multi-lode epithermal target never been drilled.

#### Nova Bana - Krakauer - Gold and Silver

- High grade discovery made in 2020.
- Rock chip samples assayed up to 283 g/t Au and 1,700 g/t Ag.
- 5 holes planned for 750 metres, concurrent with Anton drilling.





The Directors are pleased to present the March 2021 Quarterly Activities Report for Prospech Limited ('Prospech' or 'the Company') and its controlled entities ('the Group').

# **Operations**

# **Cejkov-Zemplin Exploration Licence (100% Prospech)**

## **Drilling program at Zemplin**

The Zemplin prospect is part of the 29.23 km<sup>2</sup>, 100%-owned Cejkov-Zemplin licence, located in eastern Slovakia. Zemplin is prospective for epithermal precious metals and base metals vein-style mineralisation and has potential also for VMS deposits. The mineralisation is hosted within a sequence of acid to intermediate volcanic rocks, comprising mainly andesite, rhyodacite and quartz-diorite porphyry.

Historical drilling by the Slovak Geological Survey intersected low temperature, banded epithermal veins with significant silver and base metals:

- VS-19: 2.5m at 514 g/t Ag, 8.3 % Zn and 13.3 % Pb from 95.0m
- VS-20: 3.7m at 127 g/t Ag, 11.6% Zn and 10.2% Pb from 145.1m

Prospech has now completed two holes, CZDD001 and CZDD002, for a total of 375 metres. These holes were drilled to follow up the high grade intercepts in VS-19 and VS-20. In total, the new holes intersected over 40 epithermal veins, hosted within zones of hydrothermally altered rhyodacitic and andesitic volcanics. The mercury mineral, cinnabar, has been identified in the core which suggests that the current drilling is relatively high up in the epithermal system, indicating a well preserved mineralised package and therefore, potential for precious metals at depth. Two further holes are planned, after which the drill rig will move to the Anton drilling program within the Company's Hodrusa-Hamre exploration licence.

Samples are currently being prepared and first assay results are expected in late April or early May 2021.



Zemplin structure highlighted to the south which occurs within the same volcanic massif as the Brehov deposit (2Mt @, 214 g/t Ag 4.4% Pb and 6.6% Zn).



# **Hodrusa-Hamre Exploration Licence (100% Prospech)**

## **Hodrusa-Hamre - Drilling preparation at Anton**

Hodrusa-Hamre Licence - Anton Vein - Gold and Silver

The Anton vein and its associated structures has been a substantial historical producer of gold and silver and has a known strike length of 3.5 kilometres. The mine was worked to a depth of approximately 400 metres at its deepest extent. Prospech's initial exploration program at Anton will focus on the northern 500 metre strike length of the system, testing the structures to a depth 200 to 300 metres below surface, which is below the historical mine in this section of the reef.

Seventeen rock chip samples collected by Prospech geologists from the Anton workings and from historical spoil heaps averaged 8.6 g/t Au and 464 g/t Ag with a peak value of 52.6 g/t Au.

Despite its historical significance as a gold and silver mine, Anton has never before been drilled or explored by modern methods. The Company is planning to drill at least 6 holes for a total of approximately 2,000 metres in the first pass drilling program.

The drilling contractor currently drilling at Zemplin is scheduled for mobilisation to Anton in late April 2021.



Hodrusa-Hamre Exploration Licence – drill pegs after refinement of the 2,000m high grade Anton zone drill program.

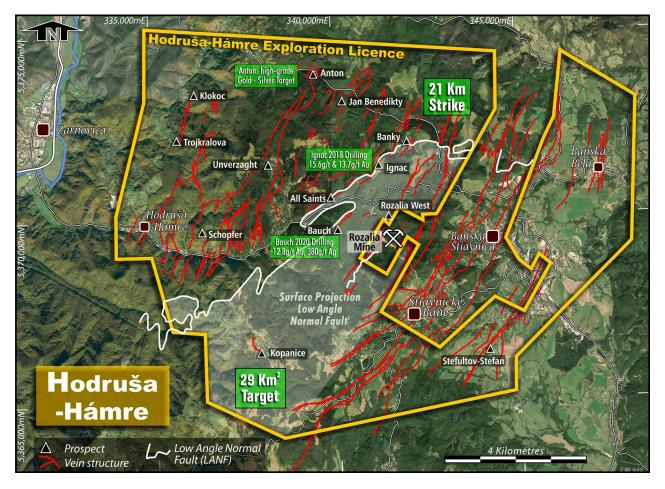


## Hodrusa-Hamre - Review of drilling program at Bauch

Phase I drilling was designed to test the extension of a major detachment fault (locally known as a low angle normal fault or LANF) onto the Company's Hodrusa-Hamre exploration licence. Mineralisation at the nearby, currently operating Rozalia underground gold mine is controlled by the LANF, the surface trace of which falls mainly on the Company's Hodrusa-Hamre exploration licence.

- High grade gold and silver intersections confirm LANF structural target
- BADD001: 12.80 g/t Au and 380.0 g/t Ag (2.3% Pb, 1.4% Zn) from 89.1m to 90.1m
- BADD002: 0.91 g/t Au and 15.4 g/t Ag (0.44% Pb, 0.94% Zn) from 114.5m to 116.5m
  - o Incl. 2.07 g/t Au and 15.4 g/t Ag (0.11% Pb, 0.23% Zn) from 114.5m to 115.0m
  - o Incl. 1.24 g/t Au and 42.7 g/t Ag (1.37% Pb, 2.49% Zn) from 116.0m to 116.5m
- BADD003: 3.72 g/t Au and 74.1 g/t Ag (0.31% Pb, 0.74% Zn) from 88.8m to 89.5m
- BADD006: 151.0 g/t Ag, 2.07% Cu, 6.47% Pb, 6.97% Zn) from 105.2m to 105.6m
- BADD006: 2.44 g/t Au and 11.2 g/t Ag (visible gold hanging wall stockwork) from 76.0m to 77.0m
- BADD007: 69.9 g/t Ag, 0.66% Cu, 6.88% Pb, 5.43% Zn) from 151.0m to 152.0m

The Bauch vein strikes north-east and dips at 45 degrees to the south-east, in the direction of the currently operating Rozalia Mine (historic production ~1.2Mt @ 12 g/t Au, 14 g/t Ag). Phase II drilling will be designed and proposed to compete with other initiatives, after a review of near mine geometry of the LANF as it links to Bauch.



Hodrusa-Hamre exploration licence noting Bauch Phase I results and Anton location to the north of the project.



## **Nova Bana Exploration Licence (100% Prospech)**

## Extension of Nova Bana licence over high grade gold and silver discovery

In December 2020, the Company announced the grant by the Slovakian Ministry of Environment of an extension to the 100% owned Nova Bana exploration licence.

Located on the western flanks of the Stiavnica Strato Volcano within the Central Slovakian Volcanic Belt, the Nova Bana exploration licence contains the newly discovered, high grade epithermal silver and gold mineralisation within the Krakauer vein system. Prospech geologists have completed permitting, surface sampling and mapping of the Krakauer vein/zone. Rock chip grab samples were collected from historical spoil heaps and have returned precious metals assays as follows:

Sample ID	East m	North m	RL m	Au g/t	Ag g/t
PR1420	325,203	5,364,988	285.9	283.00	1,700.0
PR1422	325,198	5,364,988	288.4	1.07	80.8
PR1425	325,197	5,364,987	288.6	3.10	38.8
PR1426	325,197	5,364,987	288.6	8.03	25.7

Krakauer rock chip sample results.

It is planned that this program with commence in late April - May 2021, prior to the Anton drilling program.



Location of sample PR 1420 (283.00 g/t Au and 1,700.0 g/t Ag) within historical Krakauer workings.

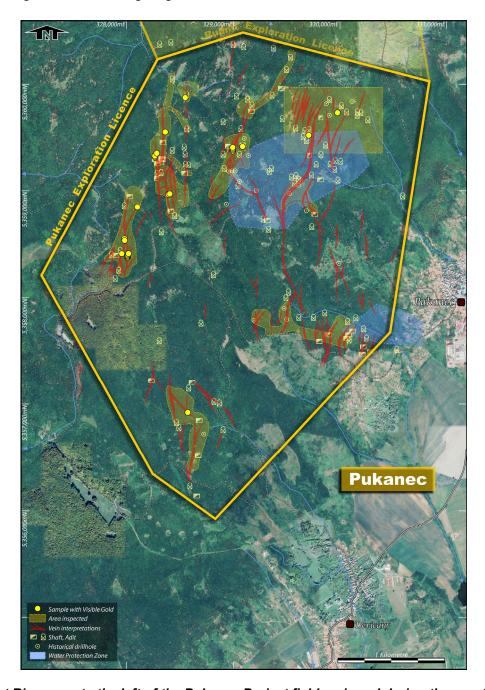


## **Rudno Exploration Licence (100% Prospech)**

No field work was completed during the quarter.

## **Pukanec Exploration Licence (100% Prospech)**

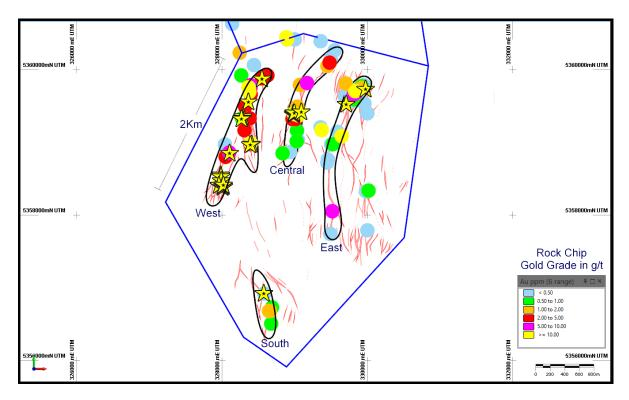
The western target zone (Ost River) at Pukanec was field reviewed with a clear association determined between high grade quartz pyrite and lower grade carbonate veins sets running in parallel. High grade (>3g/t Au average) are being prioritised. **Visible gold occurs at almost all prospect areas** so a further focus on vein density required prior to drill design. Pukanec is host to previously reported gold and silver assays up to 31.2 g/t Au and 1,703 g/t Ag.



Ost River area to the left of the Pukanec Project field reviewed during the quarter.

The western Pukanec target is promising and unusual for its high prevalence of visible gold and an association with calcite veining.





Pukanec exploration licence (blue boundary), showing the locations of rock sample assay results (large dots coloured by Au grade range), locations of samples with visible gold in hand specimens (yellow stars), mapped quartz veins (red shapes) and drill targets (labelled black shapes).

# **Jasenie Exploration Licence (100% Prospech)**

The process of renewing the tenement is currently underway.

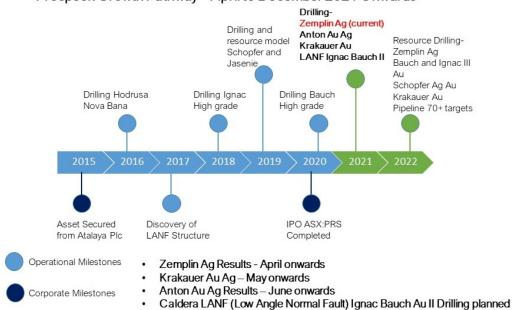
# **June 2021 Quarter Planned Activity**

Drill permits have already been received and a drilling contractor engaged for drill testing of the high grade gold-silver epithermal vein system at Krakauer and Anton, after completion of the Cejkov-Zemplin drilling program in eastern Slovakia.

All sites in next drill campaigns are being inspected by the Company's Managing Director, Jason Beckton, who is currently in Slovakia.



#### Prospech Growth Pathway - April to December 2021 Onwards



# **Corporate**

#### Mr Stephen Gemell appointed as a-Non-Executive Director

In March 2021, the Prospech Board was pleased to announce the appointment of Steve Gemell as a Non-executive Director. Mr Gemell holds an Honours Degree in Mining Engineering and has more than 40 years' experience in the mining industry, having worked throughout Australasia and in Africa, North and South America, Asia, Eastern and Western Europe. He has been Principal of Gemell Mining Engineers since its formation in Kalgoorlie in 1984, specialising in mineral property assessment, strategic studies and valuation.

#### **Expenditures**

Expenditure on mine exploration activities during the quarter totalled \$231,000. There were no expenditures on mine production and development activities during the quarter.

For further information please contact:

Jason Beckton Managing Director <u>j.beckton@prospech.com</u> +61 (0)438 888 612 Peter Nightingale
Director and Chief Financial Officer
pnightingale@prospech.com.au
+61 2 9300 3333

#### **Competent Person's Statement**

The information in this Report that relates to Exploration Results is based on information compiled by Mr Jason Beckton, who is a Member of the Australian Institute of Geoscientists. Mr Beckton, who is Managing Director of the Company, has sufficient experience which is relevant to the style of mineralisation and type of deposit under consideration and to the activity which he is undertaking to qualify as a Competent Person as defined in the 2012 edition of the 'Australasian Code for Reporting of Exploration Results, Mineral Resources and Ore Reserves'. Mr Beckton consents to the inclusion in this Report of the matters based on the information in the form and context in which it appears.

### SECTION 1 SAMPLING TECHNIQUES AND DATA

Criteria	JORC Code explanation	Commentary
Sampling techniques	<ul> <li>Nature and quality of sampling (eg cut channels, random chips, or specific specialised industry standard measurement tools appropriate to the minerals under investigation, such as down hole gamma sondes, or handheld XRF instruments, etc). These examples should not be taken as limiting the broad meaning of sampling.</li> <li>Include reference to measures taken to ensure sample representivity and the appropriate calibration of any measurement tools or systems used.</li> <li>Aspects of the determination of mineralisation that are Material to the Public Report.</li> <li>In cases where 'industry standard' work has been done this would be relatively simple (eg 'reverse circulation drilling was used to obtain 1 m samples from which 3 kg was pulverised to produce a 30 g charge for fire assay'). In other cases more explanation may be required, such as where there is coarse gold that has inherent sampling problems. Unusual commodities or mineralisation types (eg submarine nodules) may warrant disclosure of detailed information.</li> </ul>	<ul> <li>Rock chip grab samples were collected from outcrops, spoil heaps and accessible surface and underground workings of quartz veins, and zones of silicification, within Neogene volcanics under the supervision of a qualified geologist.</li> <li>Sample locations were surveyed with a handheld GPS and marked into sample books.</li> </ul>
Drilling techniques	<ul> <li>Drill type (eg core, reverse circulation, openhole hammer, rotary air blast, auger, Bangka, sonic, etc) and details (eg core diameter, triple or standard tube, depth of diamond tails, facesampling bit or other type, whether core is oriented and if so, by what method, etc).</li> </ul>	Diamond drilling HQ3 size triple tube.
Drill sample recovery	<ul> <li>Method of recording and assessing core and chip sample recoveries and results assessed.</li> <li>Measures taken to maximise sample recovery and ensure representative nature of the samples.</li> <li>Whether a relationship exists between sample recovery and grade and whether sample bias may have occurred due to preferential loss/gain of fine/coarse material.</li> </ul>	<ul> <li>Core is measure in the triple tube split before laying in the core boxes to ensure minimum disturbance and most accurate calculation of core recoveries.</li> <li>Overall core recoveries have been very high at 98%.</li> <li>Any relationship between core recovery and grade cannot be determined at this time, but due to the high core recovery, bias is considered very unlikely.</li> </ul>
Logging	<ul> <li>Whether core and chip samples have been geologically and geotechnically logged to a level of detail to support appropriate Mineral Resource estimation, mining studies and metallurgical studies.</li> <li>Whether logging is qualitative or quantitative in nature. Core (or costean, channel, etc) photography.</li> <li>The total length and percentage of the relevant intersections logged.</li> </ul>	The complete core is logged in detail by qualified geologists. Core is photographed wet and dry. All core is oriented. Detail structural measurements are collected. Core logging is a combination of qualitative and quantitative information.
Sub-sampling techniques and sample preparation	<ul> <li>If core, whether cut or sawn and whether quarter, half or all core taken.</li> <li>If non-core, whether riffled, tube sampled, rotary split, etc and whether sampled wet or dry.</li> <li>For all sample types, the nature, quality and appropriateness of the sample preparation technique.</li> <li>Quality control procedures adopted for all subsampling stages to maximise representivity of samples.</li> <li>Measures taken to ensure that the sampling is representative of the in situ material collected, including for instance results for field duplicate/second-half sampling.</li> <li>Whether sample sizes are appropriate to the grain size of the material being sampled.</li> </ul>	<ul> <li>Approximately 1 to 2 Kg of material from each rock chip was sent to the laboratory for analysis.</li> <li>All sampling done under supervision of a qualified geologist.</li> <li>Core is manually split in to 2 equal halves using a diamond saw. The core is split along the core orientation reference line, where available.</li> <li>Half-core is considered to be a high-quality and very representative method of sample.</li> <li>Sample lengths are nominally 1 metre but vary to honour geological contacts.</li> </ul>
Quality of assay data and laboratory tests	<ul> <li>The nature, quality and appropriateness of the assaying and laboratory procedures used and whether the technique is considered partial or total.</li> <li>For geophysical tools, spectrometers, handheld XRF instruments, etc, the parameters used in determining the analysis including instrument make and model, reading times, calibrations</li> </ul>	<ul> <li>Samples are stored in a secure location in Companies storage facilities and transported to the ALS laboratory in Romania for sample preparation of fine crush, riffle split and pulverizing of 1kg to 85% &lt; 75µm.</li> <li>Pulps are analyzed by ALS Romania using method code ME-ICP61, a 33 element determination using a four acid digestion and 30 gram charge fire assay with</li> </ul>

Criteria	JORC Code explanation	Commentary
	factors applied and their derivation, etc.  Nature of quality control procedures adopted (eg standards, blanks, duplicates, external laboratory checks) and whether acceptable levels of accuracy (ie lack of bias) and precision have been established.	AA finish (Au-AA25) for gold. Ore grades are analysed by OG62 – 4 acid digestion method for each element when identified.
Verification of sampling and assaying	<ul> <li>The verification of significant intersections by either independent or alternative company personnel.</li> <li>The use of twinned holes.</li> <li>Documentation of primary data, data entry procedures, data verification, data storage (physical and electronic) protocols.</li> <li>Discuss any adjustment to assay data.</li> </ul>	<ul> <li>Laboratory provides assay certificates, which are stored electronically both in ALS and Company's servers.</li> <li>Laboratory CSV files are merged with GPS Location data files using unique sample numbers as the key.</li> <li>No adjustments made to assay data.</li> </ul>
Location of data points	<ul> <li>Accuracy and quality of surveys used to locate drill holes (collar and down-hole surveys), trenches, mine workings and other locations used in Mineral Resource estimation.</li> <li>Specification of the grid system used.</li> <li>Quality and adequacy of topographic control.</li> </ul>	<ul> <li>Rock chip samples are located using handheld GPS receivers with accuracy from 10-5m.</li> <li>UTM projection WGS84 Zone 34N and local grid SJTSK03. Conversion between local and UTM grid is run through national certified web portal.</li> <li>The topographic control, using handheld GPS, was adequate for the survey.</li> <li>Drill collars are surveyed using a differential GPS or by triangulation depending of the tree cover and other environmental factors.</li> <li>Downhole surveys are taken at nominal 50m intervals down the hole. Excessive deviation is not generally a problem in this field and this interval is considered sufficient. Downhole azimuth readings at magnetic and converted to Grid by adding 6.6 degrees.</li> </ul>
Data spacing and distribution	<ul> <li>Data spacing for reporting of Exploration Results.</li> <li>Whether the data spacing and distribution is sufficient to establish the degree of geological and grade continuity appropriate for the Mineral Resource and Ore Reserve estimation procedure(s) and classifications applied.</li> <li>Whether sample compositing has been applied.</li> </ul>	It is not yet determined whether the results from this drilling will be used in a mineral resource estimate.
Orientation of data in relation to geological structure	<ul> <li>Whether the orientation of sampling achieves unbiased sampling of possible structures and the extent to which this is known, considering the deposit type.</li> <li>If the relationship between the drilling orientation and the orientation of key mineralised structures is considered to have introduced a sampling bias, this should be assessed and reported if material.</li> </ul>	<ul> <li>No bias is believed to be introduced by the sampling method.</li> <li>Drilling is designed to intersect the target structure as close to normal as is possible given the constraints of topography and access. In this program no holes were drilled at acute angles to the target structure.</li> </ul>
Sample security	The measures taken to ensure sample security.	<ul> <li>Samples were delivered to ALS Minerals laboratory in Romania by Prospech trusted contractor and were not left unattended at any time. There were no incident reports from ALS lab on sample receiver cell.</li> </ul>
Audits or reviews	The results of any audits or reviews of sampling techniques and data.	<ul> <li>No audits or reviews of the data management system have been carried out.</li> </ul>

## SECTION 2 REPORTING OF EXPLORATION RESULTS

Criteria	JORC Code explanation	Commentary
Mineral tenement and land tenure status	<ul> <li>Type, reference name/number, location and ownership including agreements or material issues with third parties such as joint ventures, partnerships, overriding royalties, native title interests, historical sites, wilderness or national park and environmental settings.</li> <li>The security of the tenure held at the time of reporting along with any known impediments to obtaining a license to operate in the area.</li> </ul>	<ul> <li>Prospech Limited, through subsidiaries and contractual rights, holds 100% rights on the Hodrusa-Hamre - Banska Stiavnica, Nova Bana, Rudno, Pukanec and Jasenie tenements.</li> <li>The laws of Slovakia relating to exploration and mining have various requirements. As the exploration advances specific filings and environmental or other studies may be required. There are ongoing requirements under Slovakian mining laws that will be required at each stage of advancement. Those filings and studies are maintained and updated as required by Prospech's environmental and permit advisors specifically engaged for such purposes.</li> <li>The Company is the manager of operations in accordance with generally accepted mining industry standards and practices.</li> </ul>

Criteria	JORC Code explanation	Commentary
Exploration done by other parties	Acknowledgment and appraisal of exploration by other parties.  Acknowledgment and appraisal of exploration by other parties.  Acknowledgment and appraisal of exploration by other parties.	<ul> <li>Anciently, the target was silver, the currency of the day, and more recently, during the Communist era, the targets were industrial base metals, copper, lead, zinc and others. As a result, much of the country, including the Company's exploration license areas, has not been subject to modern western exploration methodology or exploitation.</li> <li>Slovakia has a known mining history dating to Celtic times and earlier. Tools used by prehistoric miners at Spania Dolina, near Banska Bystrica are dated as early as 2000-1700 BC. Major production of metals (primarily copper and silver) occurred during the medieval period. The second oldest mining institute in the world is located at Banska Stiavnica and the local population is proud of their mining heritage, holding a three day mining festival every year. The mint at nearby Kremnica has operated for over six hundred years and continues to operate today.</li> <li>Communist era base metal and coal production was substantial and smelting of aluminium and nickel (material imported from Hungary and Albania) was carried out. Coal, gold, silver, talc, anhydrite and magnesite (and limestone, dolomite and gravel), bentonite, zeolite and industrial minerals are being mined in Slovakia today. An underground gold mine on a third party mining lease enclosed within the HHBS exploration license, the Rozalia Mine, continues in operation today, trucking a gravity/flotation concentrate to a smelter in Belgium.</li> <li>Communist era gold assays used in Government and private exploration programs have been proven to be unreliable and this must be taken into account when interpreting reports from the Communist era.</li> <li>Prospech holds 100% of two exploration licences covering approximately 115 square kilometres in the Hodrusa-Hamre/Banska Stiavnica mining district and the nearby Nova Bana goldfield where more than 1,000 years of historical production is estimated to have totalled 2.4 million ounces of gold, 120 million ounces of silver, 70,000 tonnes of cinc, 55,000 tonnes</li></ul>
Geology	<ul> <li>Deposit type, geological setting and style of mineralisation.</li> </ul>	<ul> <li>Located on the western flanks of the Stiavnica Strato Volcano within the Central Slovakian Volcanic Belt, the Nova Bana Exploration Licence covers quartz veins with classically banded, low-sulphidation epithermal textures with sulphidic "ginguro" zones, which are commonly associated with high grades of precious metals. Native gold and silver-sulphide minerals were observed in the hand specimens.</li> </ul>
Drill hole Information	<ul> <li>A summary of all information material to the understanding of the exploration results including a tabulation of the following information for all Material drill holes:         <ul> <li>easting and northing of the drill hole collar</li> <li>elevation or RL (Reduced Level – elevation above sea level in metres) of the drill hole collar</li> <li>dip and azimuth of the hole</li> <li>down hole length and interception depth</li> <li>hole length.</li> </ul> </li> <li>If the exclusion of this information is justified on the basis that the information is not Material and this exclusion does not detract from the understanding of the report, the Competent Person should clearly explain why this is the case.</li> </ul>	Hole_ID

			Comment	al y	
Hole_ID	Depth	Die	MAG_Azimuth	UTM Azimuth	Tool
BADD001		-60.00	283.00		Compass
BADDO01	15.00		283.00		Nomad
BADD001		-60.26	282.94		
BADD001	100.00		281.91		
BADD001	142.00		280.14		
BADD002		-85.95	286.30		
BADD002		-85.95	286.30		
BADD002		-85.60	292.67		
BADD002	34.00		293.61		
BADD002		-86.02	293.15		Nomad
BADD002		-85.95	294.20	300.80	Nomad
BADD002	53.00	-86.01	293.80	300.40	Nomad
BADD002		-85.60	290.39	296.99	Nomad
BADD002	70.00	-85.37	291.68	298.28	Nomad
BADD002		-85.38	290.97		
BADD002	94.00		299.08		Nomad
BADD002	100.00		295.18		
BADD002	106.00		297.57		
BADD002	118.00		300.55		
BADD002	130.00		300.67		
BADD002	142.00		296.42		
BADD002	150.00		301.43		
BADD002	154.00		297.11		
BADD002	166.00		303.63		Nomad
BADD002	178.00		298.82		
BADD002	190.00		301.21		Nomad
BADD003		-60.00	311.00		Compass
BADD003	12.00		311.72		
BADD003	18.00	-60.21	311.70	318.30	Nomad
BADD003	29.00	-60.50	311.16	317.76	Nomad
BADD003	41.00	-60.04	311.28	317.88	Nomad
BADD003	50.00	-59.70	311.90	318.50	Nomad
BADD003	53.00	-60.04	312.28	318.88	Nomad
BADD003	65.00	-59.72	311.52	318.12	Nomad
BADD003	77.00	-59.17	311.85	318.45	Nomad
BADD003	89.00	-58.98	311.60	318.20	Nomad
BADD003	100.00	-58.38	312.26	318.86	Nomad
BADD003	101.00	-58.63	311.59	318.19	Nomad
BADD003	113.00		312.26		
BADD003 BADD003	125.00 137.00		312.31 312.31		Nomad Nomad
BADD003  Hole_ID	137.00 Depth	-57.69 Dip	312.31	318.91	Nomad
Hole_ID BADD004	137.00 Depth 0.00	-57.69 <b>Dip</b> -60.00	312.31 MAG_Azimuth 312.88	318.91 UTM_Azimuth 3 319.48	Nomad  Tool Nomad
Hole_ID BADD004 BADD004	Depth 0.00 30.00	-57.69  Dip -60.00 -61.06	312.31 MAG_Azimuth 312.88 312.88	318.91  UTM_Azimuth 3 319.48 3 319.48	Tool Nomad Nomad
Hole_ID BADD004 BADD004 BADD004	Depth 0.00 30.00 50.00	-57.69 <b>Dip</b> -60.00 -61.06 -60.61	312.31 MAG_Azimuth 312.88 312.88	UTM_Azimuth 3 319.48 3 321.00	Tool Nomad Nomad Nomad
Hole_ID BADD004 BADD004 BADD004 BADD005	Depth 0.00 30.00 50.00 0.00	-57.69 <b>Dip</b> -60.00 -61.06 -60.61 -86.00	312.31 MAG_Azimuth 312.88 314.40 320.00	UTM_Azimuth 3 319.48 3 321.00 3 326.60	Tool Nomad Nomad Nomad
Hole_ID BADD004 BADD004 BADD004 BADD005 BADD005	Depth 0.00 30.00 50.00 0.00 15.00	Dip -60.00 -61.06 -60.61 -86.00 -86.10	312.31 MAG_Azimuth 312.88 312.44 320.00 320.89	UTM_Azimuth 3 319.48 3 321.00 3 326.60 9 327.49	Tool Nomad Nomad Nomad
Hole_ID BADD004 BADD004 BADD005 BADD005 BADD005	Depth 0.00 30.00 50.00 0.00 15.00 35.00	Dip -60.00 -61.06 -60.61 -86.00 -86.10	MAG_Azimuth 312.88 312.44 320.00 320.89 320.75	UTM_Azimuth 3 319.48 3 319.48 3 321.00 3 326.60 3 327.49 3 327.35	Tool Nomad Nomad Nomad Nomad
Hole_ID BADD004 BADD004 BADD005 BADD005 BADD005 BADD005 BADD005	Depth 0.00 30.00 50.00 0.00 15.00 35.00 47.00	Dip -60.00 -61.06 -60.61 -86.00 -85.84 -85.43	MAG_Azimuth	318.91 UTM_Azimuth 3 319.48 3 321.00 3 26.60 3 27.49 3 27.35 2 327.82	Tool Nomad Nomad Nomad Nomad Nomad
Hole_ID BADD004 BADD004 BADD005 BADD005 BADD005 BADD005 BADD005 BADD005 BADD005	Depth 0.00 30.00 50.00 0.00 15.00 35.00 47.00 50.00	Dip -60.00 -61.06 -60.61 -86.00 -85.84 -85.43 -85.60	MAG_Azimuth	318.91 UTM_Azimuth 3 319.48 3 321.00 3 326.60 9 327.49 6 327.35 2 329.86	Tool Nomad Nomad Nomad Nomad Nomad Nomad Nomad
Hole_ID BADD004 BADD004 BADD005 BADD005 BADD005 BADD005 BADD005 BADD005 BADD005 BADD005	Depth 0.00 30.00 50.00 0.00 15.00 35.00 47.00 59.00	Dip -60.00 -61.06 -60.61 -86.00 -85.84 -85.84 -85.60 -85.58	MAG_Azimuth 312.88 312.88 314.44 320.00 320.89 320.75 321.22 323.26	318.91  UTM_Azimuth 3	Tool Nomad
Hole_ID BADD004 BADD004 BADD005	Depth 0.00 30.00 50.00 0.00 15.00 35.00 47.00 50.00 71.00	Dip -60.00 -61.06 -60.61 -86.00 -86.10 -85.84 -85.43 -85.60 -85.58 -85.49	MAG_Azimuth	UTM_Azimuth 3 319.48 3 319.48 3 321.00 3 326.60 3 327.49 3 327.35 2 327.82 5 329.86	Tool Nomad
BADDOO3  Hole_ID BADDOO4 BADDOO4 BADDOO5	Depth 0.00 30.00 50.00 15.00 35.00 47.00 59.00 71.00 83.00	Dip -60.00 -61.06 -60.61 -86.00 -85.84 -85.84 -85.58 -85.58	MAG_Azimuth 312.88 312.88 314.40 320.00 320.88 320.75 321.22 323.26 322.70 321.73 318.95	318.91  UTM_Azimuth 3 319.48 3 319.48 3 321.00 3 326.60 9 327.35 2 327.82 5 329.86 0 329.30 3 328.33 5 325.55	Tool Nomad
BADDOO3  Hole_ID  BADDOO4  BADDOO4  BADDOO5	Depth 0.00 30.00 50.00 15.00 35.00 47.00 59.00 71.00 83.00 95.00	Dip -60.00 -61.06 -60.61 -86.00 -85.84 -85.43 -85.58 -85.58 -85.58 -85.70	MAG_Azimuth 312.88 314.40 320.00 320.88 320.75 321.22 323.26 322.77 321.73 318.95	UTM_Azimuth 3 319.48 3 319.48 3 321.00 3 326.60 9 327.49 5 327.82 5 329.86 0 329.30 3 328.33 5 325.55 3 330.63	Tool Nomad
Hole_ID BADD004 BADD004 BADD005	Depth 0.00 30.00 50.00 15.00 35.00 47.00 59.00 71.00 83.00 95.00	Dip -60.00 -61.06 -60.61 -86.00 -85.84 -85.43 -85.58 -85.58 -85.58 -85.70 -85.88	MAG_Azimuth 312.88 312.88 312.88 314.44 320.00 320.88 320.75 321.22 323.26 322.77 318.95 324.03	318.91  UTM_Azimuth 3	Tool Nomad
BADDOO3  Hole_ID BADDOO4 BADDOO4 BADDOO5	Depth 0.00 30.00 50.00 15.00 35.00 47.00 59.00 71.00 83.00 95.00 100.00	-57.69  Dip -60.00 -61.06 -86.00 -86.00 -85.84 -85.83 -85.60 -85.58 -85.70 -85.88 -85.37	MAG_Azimuth 312.88 312.88 314.44 320.00 320.88 320.75 321.22 323.26 322.77 321.89 324.03 323.68	318.91  UTM_Azimuth 3	Tool Nomad
BADDOOS  Hole_ID BADDOO4 BADDOO4 BADDOO5	Depth 0.00 30.00 50.00 0.00 15.00 35.00 47.00 59.00 71.00 83.00 95.00 100.00 107.00 119.00	-57.69  Dip  -60.00 -61.06 -60.61 -86.61 -85.84 -85.43 -85.58 -85.49 -85.58 -85.70 -85.88	MAG_Azimuth 312.88 314.44 320.00 320.89 320.75 321.22 323.26 322.77 321.73 318.95 324.05 323.66 323.95	UTM_Azimuth 3	Tool Nomad
BADDOOS  Hole_ID BADDOO4 BADDOO4 BADDOO5	Depth 0.00 30.00 50.00 0.00 15.00 35.00 47.00 59.00 71.00 83.00 95.00 100.00 107.00 119.00	-57.69 Dip -60.00 -61.06 -60.61 -86.00 -85.84 -85.43 -85.58 -85.58 -85.58 -85.70 -85.88 -85.71 -85.88	MAG_Azimuth 312.88 312.88 314.44 320.00 320.89 320.75 321.22 323.26 322.70 321.73 318.90 323.66 323.93 320.90	318.91  UTM_Azimuth 3	Tool Nomad
BADDOOS  Hole_ID BADDOO4 BADDOO4 BADDOO5	Depth 0.00 30.00 50.00 0.00 15.00 35.00 47.00 59.00 71.00 83.00 95.00 100.00 107.00 131.00	Dip -60.00 -61.06 -60.61 -86.00 -85.84 -85.43 -85.58 -85.59 -85.58 -85.70 -85.83 -85.34 -85.36	MAG_Azimuth 312.88 312.88 314.40 320.00 320.89 320.75 321.22 323.26 322.70 321.73 318.95 324.03 323.66 323.95 320.95 320.97 323.77	318.91  UTM_Azimuth 3	Tool Nomad
BADDOOS  Hole_ID BADDOO4 BADDOO4 BADDOO5	Depth 0.00 30.00 50.00 0.00 15.00 35.00 47.00 59.00 71.00 83.00 95.00 100.00 107.00 119.00	Dip -60.00 -61.06 -60.61 -86.00 -85.84 -85.49 -85.58 -85.70 -85.88 -85.70 -85.88 -85.70 -85.88 -85.70 -85.88	MAG_Azimuth 312.88 312.88 312.88 314.40 320.00 320.88 320.75 321.22 323.26 322.77 321.75 318.95 324.03 323.66 323.93 320.90 323.77 323.70	318.91  UTM_Azimuth 3	Tool Nomad
BADDOOS  Hole_ID BADDOO4 BADDOO4 BADDOO5	Depth 0.00 30.00 50.00 0.00 35.00 47.00 59.00 71.00 83.00 95.00 100.00 119.00 131.00 143.00	-57.69 Dip -60.00 -61.06 -60.61 -85.84 -85.84 -85.50 -85.58 -85.70 -85.88 -85.73 -85.74 -85.36 -85.37 -85.34 -85.36	MAG_Azimuth 312.88 312.88 314.40 320.00 320.89 320.75 321.22 323.26 322.70 321.73 318.95 324.03 323.66 323.95 320.95 320.97 323.77	318.91  UTM_Azimuth 3	Tool Nomad
BADDOOS  Hole_ID  BADDOO4  BADDOO4  BADDOO5	Depth 0.00 30.00 50.00 15.00 47.00 59.00 71.00 83.00 95.00 107.00 119.00 131.00 143.00 150.00 155.00	-57.69 Dip -60.00 -61.06 -60.61 -86.00 -85.84 -85.43 -85.58 -85.59 -85.58 -85.57 -85.58 -85.74 -85.36 -85.37 -85.34	MAG_Azimuth 312.88 312.88 312.88 314.44 320.00 320.88 320.75 321.22 323.26 322.77 318.95 324.03 323.68 323.95 320.97 323.77 323.77	318.91  UTM_Azimuth 3	Tool Nomad
BADDOOS  Hole_ID  BADDOO4  BADDOO4  BADDOO5	Depth 0.00 30.00 50.00 15.00 35.00 47.00 59.00 71.00 83.00 95.00 100.00 119.00 131.00 143.00 155.00 167.00 179.00	-57.69 Dip -60.00 -61.06 -60.61 -86.00 -85.84 -85.43 -85.58 -85.59 -85.58 -85.57 -85.58 -85.74 -85.36 -85.37 -85.34	MAG_Azimuth 312.88 314.44 320.00 320.89 320.77 321.22 323.26 322.77 321.73 318.99 324.03 323.68 323.93 320.97 323.77 323.70 326.10 324.78	318.91  UTM_Azimuth 3	Tool Nomad
BADDOOS  Hole_ID  BADDOO4  BADDOO4  BADDOO5	Depth 0.00 30.00 50.00 15.00 35.00 47.00 59.00 71.00 83.00 95.00 100.00 119.00 131.00 143.00 155.00 155.00 167.00 179.00 0.00	-57.69 Dip -60.00 -61.06 -60.61 -86.00 -85.84 -85.43 -85.58 -85.58 -85.58 -85.57 -85.74 -85.36 -	MAG_Azimuth 312.88 314.44 320.00 320.89 320.75 321.22 323.26 322.77 321.73 323.70 323.61 323.77 323.77 323.70 326.10 324.78	318.91  UTM_Azimuth 3	Tool Nomad
BADDOOS  Hole_ID BADDOO4 BADDOO4 BADDOO5	Depth 0.00 30.00 50.00 0.00 15.00 35.00 47.00 59.00 71.00 83.00 95.00 100.00 119.00 143.00 155.00 167.00 179.00 0.00 15.00	-57.69 Dip -60.00 -61.06 -60.61 -86.00 -85.84 -85.43 -85.58 -85.59 -85.57 -85.74 -85.37 -85.37 -85.34 -85.33 -85.34 -85.35 -85.34 -85.34 -85.34 -85.34 -85.34 -85.35 -85.34 -85.35 -85.34 -85.35 -85.34 -85.35 -	MAG_Azimuth 312.88 314.44 520.00 320.89 320.75 321.72 323.26 322.70 321.73 318.90 323.66 323.93 320.90 323.77 323.70 324.78 326.90 324.78 326.90 324.78	318.91  UTM_Azimuth 3	Tool Nomad
BADDOOS  Hole_ID BADDOO4 BADDOO4 BADDOO5	Depth 0.00 30.00 50.00 0.00 15.00 35.00 47.00 59.00 71.00 83.00 95.00 100.00 119.00 143.00 155.00 167.00 179.00 0.00 15.00	-57.69 Dip -60.00 -61.06 -60.61 -85.84 -85.43 -85.50 -85.58 -85.70 -85.88 -85.73 -85.37 -85.34 -85.67 -85.33 -85.61 -85.34 -85.34 -	MAG_Azimuth 312.88 312.88 312.88 314.40 320.00 320.88 320.75 321.22 323.26 322.77 321.75 318.99 324.03 323.66 323.99 323.77 326.10 324.76 326.10 324.76 326.10 324.76 326.10 324.76 326.10 324.76 326.10 324.76 326.10 324.76	318.91  UTM_Azimuth 3	Tool Nomad
BADDOO3	Depth 0.00 30.00 50.00 0.00 35.00 47.00 59.00 71.00 83.00 95.00 107.00 119.00 143.00 155.00 179.00 0.00 0.00 150.00 150.00 150.00 150.00 150.00	-57.69  Dip -60.00 -61.06 -60.61 -85.84 -85.43 -85.60 -85.58 -85.70 -85.88 -85.73 -85.74 -85.36 -85.37 -85.34 -85.61 -61.31 -61.73 -62.60	MAG_Azimuth 312.88 312.88 312.88 314.40 320.00 320.88 320.75 321.22 323.26 322.77 321.75 318.99 324.03 323.66 323.99 323.77 326.10 324.76 326.10 324.76 326.10 324.76 326.10 324.76 326.10 324.76 326.10 324.76 326.10 324.76	318.91  UTM_Azimuth 3	Tool Nomad
BADDOO3	Depth 0.00 30.00 50.00 15.00 47.00 59.00 71.00 83.00 95.00 107.00 119.00 131.00 143.00 143.00 149.00 179.00 179.00 150.00 150.00 150.00 150.00 150.00 150.00 150.00 150.00 150.00	-57.69  Dip -60.00 -61.06 -60.61 -86.00 -85.84 -85.43 -85.60 -85.58 -85.74 -85.36 -85.37 -85.74 -85.36 -61.31 -61.31 -61.31 -61.33 -62.60 -62.85	MAG_Azimuth 312.88 314.44 320.00 320.89 320.77 321.72 318.99 324.03 323.66 323.91 323.77 323.77 326.11 324.78 326.90 324.55 310.67 310.67	318.91  UTM_Azimuth 3	Tool Nomad
BADDOO3	Depth 0.00 30.00 50.00 15.00 47.00 59.00 71.00 83.00 95.00 107.00 119.00 143.00 155.00 167.00 179.00 0.00 150.00 150.00 150.00 180.00	-57.69  Dip -60.00 -61.06 -60.61 -86.00 -85.84 -85.43 -85.60 -85.58 -85.74 -85.36 -85.37 -85.74 -85.36 -61.31 -61.31 -61.31 -61.33 -62.60 -62.85	MAG_Azimuth 312.88 314.44 320.00 320.89 320.77 321.72 318.99 324.03 323.66 323.91 323.77 323.77 326.11 324.78 326.90 324.55 310.67 310.67	318.91  UTM_Azimuth 3	Tool Nomad
BADDOO3  Hole_ID  BADDOO4  BADDOO4  BADDOO5  BADDOO6  BADDOO6	Depth 0.00 30.00 50.00 15.00 35.00 47.00 59.00 71.00 83.00 95.00 100.00 131.00 143.00 150.00 150.00 150.00 150.00 150.00 150.00 100.00 100.00	-57.69  Dip -60.00 -61.06 -60.61 -86.00 -85.84 -85.43 -85.60 -85.58 -85.74 -85.36 -85.37 -85.74 -85.36 -61.31 -61.31 -61.31 -61.32 -62.60 -62.85 -63.18	MAG_Azimuth 312.88 314.44 320.00 320.89 320.75 321.22 323.26 322.77 321.73 323.66 323.93 320.90 323.77 323.70 326.10 324.78 326.90 324.78 326.90 324.78 326.90 324.78 326.90 324.78 326.90 324.78 326.90 324.78 326.90 324.78	318.91  UTM_Azimuth 3	Tool Nomad
BADDOO3  Hole_ID BADDOO4 BADDOO4 BADDOO5 BADDOO6	Depth 0.00 30.00 50.00 0.00 15.00 35.00 47.00 59.00 107.00 119.00 143.00 155.00 1	-57.69  Dip -60.00 -61.06 -60.61 -86.00 -85.84 -85.43 -85.60 -85.58 -85.74 -85.36 -85.34 -85.37 -85.34 -85.37 -85.34 -85.37 -85.34 -85.37 -85.34 -85.35 -61.31 -61.31 -61.73 -62.60 -62.85 -63.18 -61.02	MAG_Azimuth 312.88 314.44 320.00 320.89 320.75 321.22 323.26 322.77 321.73 318.99 324.03 323.66 323.93 320.90 323.77 323.70 326.10 324.78 310.67 310.67 310.67 310.67 310.77 309.82 309.81	318.91  UTM_Azimuth 3	Tool Nomad
BADDOO3  Hole_ID BADDOO4 BADDOO4 BADDOO5 BADDOO6 BADDOO7	Depth 0.00 30.00 50.00 0.00 15.00 35.00 47.00 59.00 107.00 119.00 143.00 155.00 1	-57.69  Dip -60.00 -61.06 -60.61 -85.84 -85.43 -85.60 -85.58 -85.70 -85.88 -85.77 -85.33 -85.43 -85.61 -61.31 -61.31 -61.31 -61.61 -62.85 -63.18	MAG_Azimuth 312.88 314.44 520.00 320.89 320.75 321.72 323.26 322.70 321.73 318.99 324.93 320.90 323.77 323.70 326.10 324.78 326.90 324.78 326.90 324.77 326.10 324.78 326.90 324.78 326.90 324.78 326.90 324.78 326.90 324.78	318.91  UTM_Azimuth 3	Tool Nomad
BADDOO3	Depth 0.00 30.00 50.00 15.00 47.00 59.00 71.00 83.00 95.00 107.00 119.00 131.00 155.00 167.00 179.00 179.00 179.00 179.00 180.00 150.00	-57.69  Dip -60.00 -61.06 -60.61 -85.84 -85.43 -85.60 -85.58 -85.70 -85.88 -85.73 -85.74 -85.36 -61.31 -61.73 -62.60 -62.85 -63.18 -61.02 -61.71 -61.59	MAG_Azimuth 312.88 312.88 312.88 314.94 320.00 320.88 320.75 321.22 323.26 322.77 321.75 318.99 323.77 326.10 324.76 326.10 324.76 326.10 324.77 326.10 324.77 326.10 324.77 326.10 324.77 326.10 324.77 326.10 324.77 326.10 324.77 326.10 324.77 326.10 324.77 326.10 324.77 326.10 324.77 326.10 324.77 326.10 324.77 326.10 324.77 326.10 324.77 326.10 324.77 326.10 324.77 326.10 327 327 327 327 328 329.37 329.3	318.91  UTM_Azimuth 3	Tool Nomad
BADDOO3  Hole_ID  BADDOO4  BADDOO4  BADDOO5  BADDOO6  BADDOO7  BADDOO7  BADDOO7	Depth 0.00 30.00 50.00 15.00 47.00 59.00 71.00 83.00 107.00 131.00 143.00 155.00 167.00 155.00 167.00 150.00 150.00 150.00 150.00 150.00 150.00 180.00 23.00 50.00 100.00	-57.69  Dip -60.00 -61.06 -60.61 -86.00 -85.84 -85.43 -85.60 -85.58 -85.70 -85.88 -85.77 -85.74 -85.36 -61.31 -61.31 -61.31 -61.31 -61.61 -61.61 -61.61 -61.71 -61.59 -62.23	MAG_Azimuth	318.91  UTM_Azimuth 3	Tool Nomad
BADDOO3	Depth 0.00 30.00 50.00 15.00 47.00 59.00 100.00 107.00 119.00 131.00 143.00 155.00 167.00 150.00 167.00 150.00 150.00 100.00 150.00 150.00 150.00 150.00 150.00 150.00 150.00 150.00 150.00 150.00 150.00 150.00 150.00 150.00	-57.69  Dip -60.00 -61.06 -60.61 -86.00 -85.84 -85.43 -85.60 -85.58 -85.70 -85.88 -85.77 -85.74 -85.36 -61.31 -61.31 -61.31 -61.31 -61.61 -61.61 -61.61 -61.71 -61.59 -62.23	MAG_Azimuth 312.88 314.44 320.00 320.89 320.75 321.22 323.26 322.77 321.73 323.66 323.93 320.99 324.76 326.11 326.11 326.17 326.	318.91  UTM_Azimuth 3	Tool Nomad
BADDOO3	Depth 0.00 30.00 50.00 15.00 35.00 47.00 59.00 100.00 107.00 119.00 131.00 143.00 155.00 167.00 150.00 150.00 150.00 150.00 150.00 150.00 150.00 150.00 150.00 150.00 100.00 100.00 100.00 100.00 100.00 100.00 100.00 100.00 100.00 100.00 100.00 100.00 100.00	-57.69  Dip -60.00 -61.06 -60.61 -86.00 -85.84 -85.43 -85.60 -85.58 -85.74 -85.36 -85.37 -85.74 -85.36 -61.31 -61.31 -61.31 -61.31 -61.69 -62.60 -62.85 -63.18 -61.02 -61.02 -61.02 -61.03 -61.69	MAG_Azimuth 312.88 314.44 320.00 320.89 320.75 321.22 323.26 322.77 321.73 318.99 324.09 323.77 323.70 326.10 324.78 326.90 324.78 326.90 324.78 310.67 310.67 310.77 309.83 309.81 313.74 313.88 314.84	318.91  UTM_Azimuth 3	Tool Nomad
Hole_ID	Depth 0.00 30.00 50.00 0.00 15.00 35.00 47.00 59.00 107.00 119.00 119.00 155.00 155.00 155.00 167.00 155.00	-57.69  Dip -60.00 -61.06 -60.61 -86.00 -85.84 -85.43 -85.60 -85.58 -85.74 -85.36 -85.37 -85.74 -85.36 -61.31 -61.73 -61.73 -61.69 -62.60 -62.85 -63.18 -61.02 -61.02 -61.02 -61.71 -61.59 -61.69 -60.77	MAG_Azimuth 312.88 312.88 312.88 314.40 320.00 320.88 320.75 321.22 323.26 322.70 321.75 318.95 324.03 323.66 323.93 323.77 326.10 324.76 326.90 324.54 310.67 310.67 310.77 309.82 309.81 313.95 313.95 313.95 313.95 314.84 307.65	318.91  UTM_Azimuth 3	Tool Nomad
Hole_ID	Depth 0.00 30.00 50.00 0.00 15.00 35.00 47.00 59.00 107.00 119.00 119.00 155.00 155.00 155.00 167.00 155.00	-57.69  Dip -60.00 -61.06 -60.61 -60.61 -85.84 -85.43 -85.60 -85.58 -85.70 -85.88 -85.77 -85.33 -85.43 -85.61 -61.31 -61.73 -62.60 -62.85 -63.18 -61.02 -61.02 -61.02 -61.02 -61.07 -60.77 -60.77	MAG_Azimuth 312.88 312.88 312.88 314.40 320.00 320.88 320.75 321.22 323.26 322.70 321.75 318.95 324.03 323.66 323.93 323.77 326.10 324.76 326.90 324.54 310.67 310.67 310.77 309.82 309.81 313.95 313.95 313.95 313.95 314.84 307.65	318.91  UTM_Azimuth 3	Tool Nomad
Hole_ID	Depth 0.00 30.00 50.00 15.00 47.00 59.00 171.00 181.00 155.00 167.00 155.00 167.00 155.00 167.00 150.00 150.00 150.00 150.00 150.00 150.00 150.00 180.00 200.00 180.00 180.00 50.00	-57.69  Dip -60.00 -61.06 -60.61 -85.84 -85.43 -85.60 -85.58 -85.70 -85.88 -85.73 -85.74 -85.36 -61.02 -61.71 -61.59 -62.23 -61.71 -61.59 -60.77 -60.18 -60.02	MAG_Azimuth	318.91  UTM_Azimuth 3	Tool Nomad

Criteria	JORC Code explanation	Commentary
Data aggregation methods	<ul> <li>In reporting Exploration Results, weighting averaging techniques, maximum and/or minimum grade truncations (eg cutting of high grades) and cut-off grades are usually Material and should be stated.</li> <li>Where aggregate intercepts incorporate short lengths of high grade results and longer lengths of low grade results, the procedure used for such aggregation should be stated and some typical examples of such aggregations should be shown in detail.</li> <li>The assumptions used for any reporting of metal equivalent values should be clearly stated.</li> </ul>	No weighted averages reported as equal length intervals of 0.5m sampled and results have been reported with aggregated intercepts.
Relationship between mineralisation widths and intercept lengths	<ul> <li>These relationships are particularly important in the reporting of Exploration Results.</li> <li>If the geometry of the mineralisation with respect to the drill hole angle is known, its nature should be reported.</li> <li>If it is not known and only the down hole lengths are reported, there should be a clear statement to this effect (eg 'down hole length, true width not known').</li> </ul>	BADD001 intersected 1m at 12.8 g/t Au and 380 g/t Ag from 89.1m downhole with true width >98% of the drilled width. Drilling designed to intercept target at orthogonal angle to report nominal true width. Individual assay results for the reported intercepts area as follows:    Hole ID   Sample ID   From   To   Interval   Au   Ag   Cu   Pb   Zn   Role ID   Role ID
Diagrams	Appropriate maps and sections (with scales) and tabulations of intercepts should be included for any significant discovery being reported These should include, but not be limited to a plan view of drill hole collar locations and appropriate sectional views.	The location and results received for both rock chip and drill-core samples are displayed in the attached maps and/or tables. Coordinates are UTM Zone 34N.
Balanced reporting	<ul> <li>Where comprehensive reporting of all Exploration Results is not practicable, representative reporting of both low and high grades and/or widths should be practiced to avoid misleading reporting of Exploration Results.</li> </ul>	<ul> <li>Results for all mineralised samples collected in this program are displayed on the attached maps and/or tables.</li> </ul>
Other substantive exploration data	Other exploration data, if meaningful and material, should be reported including (but not limited to): geological observations; geophysical survey results; geochemical survey results; bulk samples – size and method of treatment; metallurgical test results; bulk density, groundwater, geotechnical and rock characteristics; potential deleterious or contaminating substances.	No metallurgical or bulk density tests were conducted at the project by Prospech.
Further work	<ul> <li>The nature and scale of planned further work (eg tests for lateral extensions or depth extensions or large-scale step-out drilling).</li> <li>Diagrams clearly highlighting the areas of possible extensions, including the main geological interpretations and future drilling areas, provided this information is not commercially sensitive.</li> </ul>	<ul> <li>Prospech is in the processing of submitting samples of the remaining drill core for analysis. Depending of the results, further drilling may be carried out at Bauch</li> </ul>